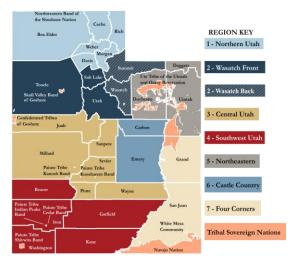
This information is from the previous 24 hours

April 26, 2023 as of 12:00



# State Lifeline Status















CLICK HERE TO SEE A CURRENT MAP FOR INCIDENTS STATEWIDE

# **Significant State Activity**

**Red Bridge Fire (Uintah County, Uintah and Ouray Reservation)** started on 4/23/23 is currently estimated at 465 acres is 90% contained. Federal resources are working on final containment and cleanup. [Incident 209] **Active** The State of Utah has declared a State of Emergency due to flooding, expiring 5/18/23.

### Other Immediate Concerns

- Active Current flood risk is spring runoff, increasing streamflows, and snowmelt. Some reported flood-related landslides being monitored.
- UDOT is monitoring roadway bridges and structures that may be more susceptible to high water flows, due to design
  or existing conditions, partners should keep an eye out for the following:
  - Embankment slopes are still in place around abutment and the approach roadway to the structure to ensure the water has not washed out the embankment supporting the roadway.
  - Significant settlement of the bridge.
  - The upstream opening or channel directly upstream does not have any debris caught on the structure or any that can impede future flood water flowing through the structure or reduce the waterway.
  - Debris or mud on the top of the structure that suggests the water overtopped the structure.
  - Any other part of the bridge that looks off or different than what you are used to.

Disclosure is not limited.

# Current State (SERT) Actions

- The Division of Emergency Mgmt. continues to provide media engagement and media coordination with other partners, in order to provide emergency public information as needed to the flood response efforts.
- Active The State EOC is now at Activation Level 2-Partial Activation.
- Active Activated Emergency Support Functions: ESF #1, ESF #5, ESF #14, ESF #15, Logistics, VDCT, and Finance.

# **Current Operational Requests**

 11 active requests are in progress regarding State sandbag resources, management of State volunteers, additional SEOC staff, other flooding response resources, and for information regarding ability to assist with flooding from USACE. 1 active requests for sandbags has been assigned and 1 active request is pending additional information for flooding response. [WebEOC]

## Region 1

### **Davis County**

 Active Kaysville City has <u>declared</u> a local emergency due to significant runoff damage in the Orchard Ridge Division, expiring on 5/19/23.

### **Rich County**

• A few small landslides on the east side of Bear Lake have been reported, but no impacts yet.

### **Morgan County**

Active Morgan County declared a local emergency related to flooding, expiring on 5/18/23.

### Region 2

### Salt Lake County

- New DEM, and UDOT will be coordinating with Salt Lake County Emergency Management, Flood Control, and Public works engineers on evaluating options for a water diversion project in Big Cottonwood Canyon tomorrow.
- Active Draper City Due to current hillside conditions, Ann's Trail is being closed to public use. People should be
  aware to stay clear of the trail due to dangerous conditions and not circumvent the closure notices.
- Update On Saturday morning, April 22nd, a landslide occurred on Springtime Road in Draper, Salt Lake County.
   Two homes (that were evacuated in October 2022 due to unstable ground conditions) collapsed as the hill they were on slid and fell into the small ravine below. The homes were vacant and others nearby are being evaluated.
- Active Millcreek declared a local emergency related to flooding, expiring on 5/13/23.
- Active Emigration Canyon <u>declared</u> a local emergency related to flooding, expiring on 5/12/23.
- Active Salt Lake County declared a local emergency related to flooding, expiring on 5/13/23.
- Active Salt Lake City <u>declared</u> a local emergency relating to flooding, expiring on 5/12/23.

### Wasatch County

- New DEM, UDOT, and UTNG are supporting Heber City in evaluating options for a water diversion project.
- Past A tanker truck's pup trailer overturned carrying approximately 2000 gallons of diesel fuel on SR 40 at MP 37.
   An estimated 947 gallons was spilled and was contained at the scene, with the remaining fuel offloaded. Clean up crews are on scene. The responsible company is actively involved in supporting the cleanup and response efforts.

# Region 3

### Juab County

Active Juab County declared a local emergency related to flooding, expiring on 5/17/23.

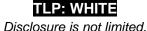
#### Millard County

Active Millard County has extended their declaration for upcoming flooding to 8/31/23.

**Region 4 -** Reports of rising rivers and streams but are below flood stage. All counties are monitoring stream flows. With the rising temperature this weekend, higher flows are expected, but no flooding events are anticipated.

#### Washington County

Active Washington County <u>declared</u> a local emergency related to flooding, expiring on 5/19/23.



Region 5 - Emergency Managers are continuing with sandbag efforts & outreach with communities. Sandbags are available in each County location. Bi-weekly meetings are being conducted to discuss potential flooding concerns and continued planning efforts.

No significant updates to report at this time.

Region 6/7 - Preparedness and sandbag messaging continue. All counties anticipate temperatures from now until May 2, 2023 that may lead to potential flooding events.

### San Juan County

• Update Higher flows have been reported on river areas and streams. They are reporting some flooding in roadways and near subdivisions in poor drainage areas.

### Tribal Nations

- The Utah Tribal Emergency Response Committee (UTERC) meetings with the Tribal Nations continue on a biweekly basis.
- No significant updates to report at this time.

Impact and activity information is provided by Local Emergency Management partners, the State Emergency Response Team (SERT), and private and non-profit partners through various coordinating communication channels. This is a developing situation, and information may quickly become outdated. Additional situation reports may be made as verified information becomes available.

# **WEATHER**

### WEATHER RISK OUTLOOK

Risk levels incorporate potential impacts from weather hazards and likelihood of occurrence for a reasonable worse case scenario.

	Wed 4/26	Thu 4/27	Fri 4/28	Sat 4/29	Sun 4/30	Mon 5/1	Tue 5/2
Northern Utah and Uinta County, WY				Snowmelt	Snowmelt	Snowmelt	Snowmelt
Central Utah				Snowmelt	Snowmelt	Snowmelt	Snowmelt
Southern Utah			Snowmelt	Snowmelt	Snowmelt	Snowmelt	Snowmelt
Risk L	_evels	Little to None	Minor	Moderate	Major	Extreme	

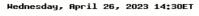
This forecast is accurate as of 4/26/23 at 0600

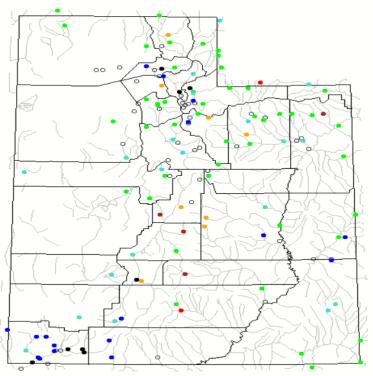
For a more detailed forecast, click here.

• A significant warming trend will increase snowmelt and result in higher flows on area rivers and streams starting in southern Utah Friday; statewide into early next week.

STREAM FLOW GAUGE MAP







### **ZUSGS**

Explanation - Percentile classes							
		•	•			•	0
Low	<10	10-24	25-75	76-90	>90	Llink	Not-ranked
Low	Much below normal	Below normal	Normal	Above normal	Much above normal	High	Not-Tallked

### Useful Links for Flooding Awareness:

<u>View and Download Flood Maps</u> | <u>NWS SLC Twitter</u> | <u>Reservoir Levels</u> | <u>Snow Water Equivalent</u> | <u>SNOTEL</u> | <u>Streamflow Gauges</u> |

<u>Avalanche Risk</u> | <u>Drought Monitor</u> | <u>Water Dashboard</u> | <u>River Levels</u> | <u>NOAA Spring Flood Outlook</u>

Useful Links for Landslide Awareness:

<u>Utah Geologic Hazards Portal</u> | <u>Landslide Current Events</u>

### **Utah Division of Emergency Management**

dem.utah.gov

For questions or comments regarding this report, call 801-538-3400 or email esf05planning@utah.gov.

Acronyms			
ESF - Emergency Support Function - ESF Purposes	DEM - (Utah) Division of Emergency Management		
ESF #1 - Transportation	DPS - (Utah) Department of Public Safety		
ESF #2 - Communications	E - East		
ESF #3 - Public Works and Engineering	ECC - Emergency Coordination Center		
ESF #4 - Firefighting	LNO - (State to Local) Liaison		
ESF #5 - Planning	NOAA - National Oceanic and Atmospheric Administration		



Disclosure is not limited.

ESF #6 - Mass Care	NWS - National Weather Service
ESF # 7 - Resource Support	SEOC - State Emergency Operations Center
ESF #8 - Health and Medical	SERT - State Emergency Response Team
ESF #9 - Search and Rescue	SNOTEL - SNOpack TELemetry
ESF #10 - Hazardous Materials	SWE - Snow Water Equivalent
ESF #11 - Agriculture, Food, Cultural Resources, and Pets	TLP - Traffic Light Protocol
ESF #12 - Energy	UDOT - Utah Department of Transportation
ESF #13 - Law Enforcement	USACE - United States Army Corps of Engineers
ESF #14 - Disaster Recovery	USGS - United States Geological Survey
ESF #15 - Public Information	UTA - Utah Transit Authority
ESF #16 - Military Support	VDCT - Volunteer and Donations Coordination Team