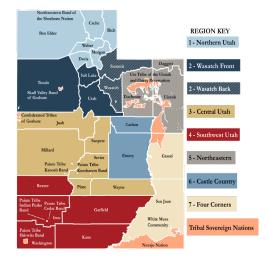
This information is from the previous 24 hours

May 10, 2023 as of 0700



State Lifeline Status



CLICK HERE TO SEE A CURRENT MAP FOR INCIDENTS STATEWIDE

Significant State Activity

New Governor Spencer Cox has announced that he is calling the legislature into a special session on May 17th to discuss ongoing flooding and the need to possibly extend the State Emergency Declaration. [Utah Legislature]

Other Immediate Concerns

- Active The most significant rises are forecasted for the South Fork of the Ogden River and Bear River at Corinne affecting Box Elder County. See Flood Warnings here [NWS Twitter]
- Active Snowmelt due to warm temperatures and upstream dam releases will continue to result in increased river flows. Some
 reported flood-related landslides are being monitored.

Current State (SERT) Actions

- Active May 1st <u>Utah Water Supply Outlook Report</u> by the Natural Resources Conservation Service (NRCS)
- Active Activated Emergency Support Functions: ESF #1, ESF #3, ESF #5, ESF #7, ESF #11, ESF #13, ESF #14, ESF #15, ESF #16, Logistics, VDCT, Volunteer Agency Liaison (VAL), VOAD, Finance, and Air Operations.

Current Operational Requests

 Active 10 active requests are in progress regarding various other flooding response and mitigation resources, 1 active request is pending additional information for flooding response. [WebEOC]

Region 1

Box Elder County

- Active Bear River went over the banks last Thursday. Pacificorp raised the release of Cutler Dam to 8000 cfs with indication that
 it will continue to go up incrementally. It takes almost 2 days for flow increases to travel from the Dam to Corinne. All river bottom
 agricultural lands are currently flooded. We are in communication with the following potentially impacted entities / infrastructure:
 - o Old Barn Community Theatre near Collinston
 - Bear Hollow Ski resort community just south of SR 30
 - o SR 102 bridge
 - o Corinne City sewer treatment plant
 - o One residence
- Update Garland City culinary water treatment plant continues to be impacted by flooding. They are continuing to pump overflow
 from the treatment facility and will continue to monitor all locations.

Cache County

- Active The Bureau of Reclamation, Utah Division of Water Resources, and Cache County are actively monitoring the Hyrum
 Dam for potential high-flow releases in the Little Bear River. [Bureau of Reclamation, Interagency Correspondence]
- Active Extending the seasonal restrictions on county roads to motorized vehicles until at least May 15th. [Cache County]

Weber County

Active The Bureau of Reclamation is actively monitoring the Causey Reservoir, overflow into the spillway began during the
morning of 5/4/23 and is ongoing. [Bureau of Reclamation, LNO Correspondence]

Region 2

Salt Lake County

- New Millcreek City has extended their Emergency Declaration until June 30th.
- Update Salt Lake County is working with UDOT to safely protect the Big Cottonwood Water Treatment Plant from possible flooding. [LNO Correspondence]
- Active Sugar House Park will be closed to vehicles through at least May 14th as controlled releases from Mountain Dell and Little
 Dell Reservoirs continue. [SLCo Parks & Recreation Twitter]
- Active SR-190 and SR-210 are being monitored and assessed daily to determine if/when road closures are needed for land/mudslides, avalanches, or other hazards. Closures are possible at any time.. [UDOT Cottonwood Canyons]

Utah County

• Active Nightly closures of SR-89 at MP 311 are expected. [UDOT]

Wasatch County

• Active K-Rails from UDOT for flood diversion are expected to be delivered 5/10. This is for protection of US-40 in Heber City.

Summit County

Active Summit County has moved to a Level 2, Partial Activation and is closely monitoring their water levels. [LNO Correspondence]

Region 3

• New Juab County has extended their Emergency Declaration until August 31st.

Region 4

Garfield County

Active Road at John's Valley Road through Black Canyon south of Antimony is now open but could close if water rises.

Washington County

New Washington Assist fire has been 100% contained.

Region 5

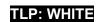
No significant updates to report at this time.

Region 6/7

• No significant updates to report at this time.

Tribal Nations

No significant updates to report at this time.



Impact and activity information is provided by Local Emergency Management partners, the State Emergency Response Team (SERT), and private and non-profit partners through various coordinating communication channels. <u>This is a developing situation, and information may quickly become outdated.</u>
Additional situation reports may be made as verified information becomes available.

EMERGENCY DECLARATIONS									
JURISDICTION	EXPIRES	JURISDICTION	EXPIRES	JURISDICTION	EXPIRES				
Draper City	5/24/23	Millard County	8/31/23	Springville City	5/30/23				
Emigration Canyon	5/12/23	Millcreek City	6/31/23	Salt Lake City	5/12/23				
Garfield County	7/3/23	Morgan County	5/18/23	Salt Lake County	5/13/23				
Juab County	8/31/23	North Ogden City	6/2/23	State of Utah	5/18/23				
Kaysville City	5/19/23	Ogden City	6/2/23	Washington County	5/19/23				
Marriott-Slaterville City	6/1/23	Spanish Fork City	5/31/23	Weber County	6/1/23				

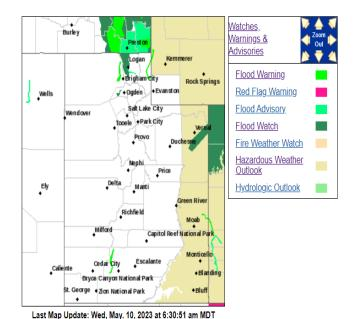
Risk levels incorporate potential impacts from weather hazards and likelihood of occurrence for a reasonable worse case scenari								
	Wed 5/10	Thu 5/11	Fri 5/12	Sat 5/13	Sun 5/14	Mon 5/15	Tue 5/16	
Northern Utah and Uinta County, WY	River Hooding	River Flooding	River Floodin					
Central Utah	Snowmelt	Snowmelt	Snowmelt	Snowmelt	Snowmelt	Snowmelt	Snowmelt	
Southern Utah	River Flooding	River Floodin						
Risk I	evels	Little to None	Minor	Moderate	Major	Extreme		

WEATHER

This forecast is accurate as of 5/10/23 at 0700 For a more detailed forecast, click here.

- Update Flood Warnings are in effect in the following areas:
 - o Bear River at Corinne
 - South Fork of the Ogden River near Huntsville
 - Active: Minor Flooding Ongoing
 - South Fork of Ogden River near Huntsville
- Another warmup this weekend into early next week will likely cause additional rises on area creeks, rivers, and streams.

FLOODING FORECAST



Useful Links for Flooding Awareness:

Floods.Utah.Gov

<u>View and Download Flood Maps | NWS SLC Twitter | Reservoir Levels | Snow Water Equivalent | SNOTEL | Streamflow Gauges | Avalanche</u>

Risk | Drought Monitor | Water Dashboard | River Levels | NOAA

Spring Flood Outlook

Useful Links for Landslide Awareness:

<u>Utah Geologic Hazards Portal</u> | <u>Landslide Current Events</u>

Useful Links for Wildfire Safety Awareness:

UT Public Wildfire Dashboard | Public Safety Power Shutoff Map |

Statewide Fire Restrictions | Smoke & Air Quality | Fire & Smoke Map |

Alert Wildfire Cameras | Utah Fire Twitter

Utah Division of Emergency Management

For questions or comments regarding this report, call 801-538-3400 or email esf05planning@utah.gov.



	Acronyms	ESFs
DCPW - Davis County Public Works	SNOTEL - SNOpack TELemetry	ESF - Emergency Support Function - ESF Purposes
DEM - (Utah) Division of Emergency Management	SUU - Southern Utah University	ESF #1 - Transportation
DNR - (Utah) Department of Natural Resources	SR - State Route	ESF #2 - Communications
EB - Eastbound	TLP - Traffic Light Protocol	ESF #3 - Public Works and Engineering
ETO - Estimated Time Opening	UDAF - Utah Department of Agriculture & Food	ESF #4 - Firefighting
Hwy - Highway	UDOT - Utah Department of Transportation	ESF #5 - Planning
I - Interstate	UGS - Utah Geological Survey	ESF #6 - Mass Care
LCC - Little Cottonwood Canyon	UHP - Utah Highway Patrol	ESF # 7 - Resource Support
LNO - (State to Local) Liaison	US - United States	ESF #8 - Health and Medical
MP - Mile Point	USACE - United States Army Corps of Engineers	ESF #9 - Search and Rescue
NB - Northbound	UT - Utah	ESF #10 - Hazardous Materials
NOAA - National Oceanic and Atmospheric Administration	UTC - Coordinated Universal Time	ESF #11 - Agriculture, Food, Cultural Resources, and Pets
NWS - National Weather Service	UTNG - Utah National Guard	ESF #12 - Energy
PIO - Public Information Officer	VAL - Volunteer Agency Liaison	ESF #13 - Law Enforcement
RMP - Rocky Mountain Power	VOAD - Voluntary Organizations Active in Disaster	ESF #14 - Disaster Recovery
SEOC - State Emergency Operations Center	VDCT - Volunteer and Donations Coordination Team	ESF #15 - Public Information
SERT - State Emergency Response Team	WB - Westbound	ESF #16 - Military Support
SLC - Salt Lake City	WBWCD - Weber Basin Water Conservatory District	
SLCo - Salt Lake County	SNOTEL - SNOpack TELemetry	