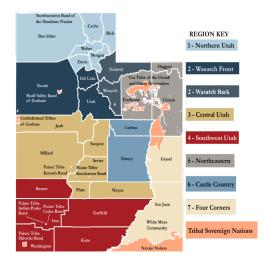
This information is from the previous 24 hours

May 18, 2023 as of 0700



State Lifeline Status



CLICK HERE TO SEE A CURRENT MAP FOR INCIDENTS STATEWIDE

Significant State Activity

Update House Joint Resolution 101 passed on 5/17/23 which extends the State Emergency Declaration until August 15, 2023. [Utah Legislature]

Other Immediate Concerns

- Active The most significant rises are forecasted for the South Fork of the Ogden River and the Sevier River near Hatch. See
 <u>Flood Warnings here</u> [NWS Twitter]
- Active Snowmelt due to warm temperatures and upstream dam releases will continue to result in increased river flows. Some
 reported flood-related landslides are being monitored.

Disclosure is not limited.

Current State (SERT) Actions

- Active May 1st <u>Utah Water Supply Outlook Report</u> provided by the Natural Resources Conservation Service (NRCS)
- Active Activated Emergency Support Functions: ESF #1, ESF #3, ESF #5, ESF #7, ESF #11, ESF #13, ESF #14, ESF #15, ESF #16, Logistics, VDCT, Volunteer Agency Liaison (VAL), Finance, and Air Operations.

Current Operational Requests

Active 8 active requests are in progress regarding various flood response and mitigation resources. 70 requests have been completed. [WebEOC]

Region 1

Rich County

• New Woodruff experienced minor flooding across SR-16 with an inch or two high of water and a span of 40'. [LNO, UHP]

Cache County

Active The Bureau of Reclamation, Utah Division of Water Resources, and Cache County are actively monitoring the Hyrum
Dam for potential high-flow releases into the Little Bear River. [Bureau of Reclamation, Interagency Correspondence]

Weber County

Active The Bureau of Reclamation is actively monitoring the Causey Reservoir, overflow into the spillway began during the
morning of 5/4/23 and is ongoing. [Bureau of Reclamation, LNO Correspondence]

Morgan County

Active Weber Water Basin will be increasing the release at Lost Creek and East Canyon. The rivers below are already running
at capacity and will be monitored closely. [LNO Correspondence]

Region 2

Salt Lake County

- New Big Cottonwood Creek is forecast to approach minor flood stage by the end of next week. [NWS]
- Active Sugar House Park loop road remains closed to vehicles until further notice. [SLCo Parks and Recreation Twitter]
- Active SR-190 and SR-210 are being monitored and assessed daily to determine if/when road closures are needed for land/mudslides, avalanches, or other hazards. Closures are possible at any time. [UDOT Cottonwood Canyons]

Summit County

- New The culverts near Old Ranch Road are at maximum capacity, and the county is actively sandbagging the road. [LNO]
- Active In the <u>Town of Echo</u>, there is currently a public notice to boil water due to contamination from flooding. [DEQ Correspondence]
 Utah County

• Active US-89 is closed until further notice at MP 311 (Thistle) due to flooding and at MP 11 due to concerns of a landslide. [инг]

Active In Vivian Park, there is currently a public notice to boil water due to contamination from flooding. [DEQ Correspondence]

Wasatch County

Active Daniel Creek is overflowing outside of its banks by Charleston and SR-113. UDOT has been on scene placing sandbags
next to the road. [LNO Correspondence]

Region 3

No significant updates to report at this time.

Region 4

Garfield County

• Active The Sevier River is over its banks in some areas and flooding low-lying areas. Actions are being taken locally to protect threatened property. [LNO Correspondence]

Region 5

Uintah County

- Active Big Brush Creek is at full capacity and is being monitored for road and culvert washout on Island Park Road. [LNO Correspondence]
- Active Green River in Jensen is forecasted to increase to above flood stage (10.8ft) around Thursday or Friday. [LNO Correspondence]

Region 6/7

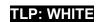
Grand & Emery County

Active The Tusher Dam on the Green River is at risk of breaching in the next week. It has not yet been breached. Temporary
emergency levees have been made, and no infrastructure or homes are threatened at this time. [LNO Correspondence]

Tribal Nations

No significant updates to report at this time.

Impact and activity information is provided by Local Emergency Management partners, the State Emergency Response Team (SERT), and private and non-profit partners through various coordinating communication channels. <u>This is a developing situation, and information may quickly become outdated.</u>
Additional situation reports may be made as verified information becomes available.



EMERGENCY DECLARATIONS								
JURISDICTION	EXPIRES	JURISDICTION	EXPIRES	JURISDICTION	EXPIRES			
<u>Draper City</u>	5/24/23	Millard County	8/31/23	Springville City	5/30/23			
Garfield County	7/3/23	Morgan County	5/18/23	Salt Lake County	6/13/23			
Juab County	8/31/23	North Ogden City	6/2/23	Extension State of Utah	8/15/23			
Kaysville City	5/19/23	Ogden City	6/2/23	Washington County	5/19/23			
Marriott-Slaterville City	6/1/23	Spanish Fork City	5/31/23	Weber County	6/1/23			
Millcreek City	6/30/23	Holladay City	6/15/23	Cache County	6/15/23			
Extension Emigration Canyon	6/15/23	Extension Salt Lake City	6/30/23					

WEATHER

This forecast is accurate as of 5/18/23 at 0700

For a more detailed forecast, click here.

- An Areal Flood Warning is in effect for areas around the Strawberry River where it enters Strawberry Reservoir in Wasatch County and for the Bear River in eastern Rich County and far northwestern Uinta County, WY.
- A Flood Advisory is in effect in the following areas:
 - Bear River At Corinne affecting Box Elder County
 - Blacksmith Fork River Near Hyrum affecting Cache County
 - Thistle Creek along US-89 in Utah County
- A Flood Watch is in effect in the following areas:
 - Lower Weber River at Plain City
 - Little Bear River below Hyrum Reservoir to Cutler Reservoir
 - o Little Bear River above Hyrum Reservoir
 - o Daniel's Creek from near mile post 40 along Highway 40 to Deer Creek Reservoir

WEATHER RISK OUTLOOK

Risk levels incorporate potential impacts from weather hazards and likelihood of occurrence for a reasonable worse case scenario.

	Thu 5/18	Fri 5/19	Sat 5/20	Sun 5/21	Mon 5/22	Tue 5/23	Wed 5/24
Northern Utah and Uinta County, WY	River Hooding	River Flooding					
Central Utah	Snowmelt						
Southern Utah	River Flooding						
Risk L	evels	Little to None	Minor	Moderate	Major	Extreme	

Useful Links for Flooding Awareness:

Floods.Utah.Gov

View and Download Flood Maps | NWS SLC Twitter | Reservoir Levels | Snow Water Equivalent | SNOTEL | Streamflow Gauges | Avalanche Risk |

<u>Drought Monitor</u> | <u>Water Dashboard</u> | <u>River Levels</u> | <u>NOAA Spring Flood Outlook</u>

Useful Links for Landslide Awareness:

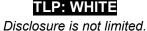
<u>Utah Geologic Hazards Portal</u> | <u>Landslide Current Events</u>

Useful Links for Wildfire Safety Awareness:

<u>UT Public Wildfire Dashboard | Public Safety Power Shutoff Map | Statewide Fire Restrictions | Smoke & Air Quality | Fire & Smoke Map | Alert Wildfire Cameras | Utah Fire Twitter</u>

Situation Reports are a product of the Utah Division of Emergency Management's Planning Section

For questions or comments regarding this report, call 801-538-3400 or email esf05planning@utah.gov.



	Acronyms	ESFs
DCPW - Davis County Public Works	SNOTEL - SNOwpack TELemetry	ESF - Emergency Support Function - ESF Purposes
DEM - (Utah) Division of Emergency Management	SUU - Southern Utah University	ESF #1 - Transportation
DNR - (Utah) Department of Natural Resources	SR - State Route	ESF #2 - Communications
EB - Eastbound	TLP - Traffic Light Protocol	ESF #3 - Public Works and Engineering
ETO - Estimated Time Opening	UDAF - Utah Department of Agriculture & Food	ESF #4 - Firefighting
Hwy - Highway	UDOT - Utah Department of Transportation	ESF #5 - Planning
I - Interstate	UGS - Utah Geological Survey	ESF #6 - Mass Care
LCC - Little Cottonwood Canyon	UHP - Utah Highway Patrol	ESF # 7 - Resource Support
LNO - (State to Local) Liaison Officer	US - United States	ESF #8 - Health and Medical
MP - Mile Point	USACE - United States Army Corps of Engineers	ESF #9 - Search and Rescue
NB - Northbound	UT - Utah	ESF #10 - Hazardous Materials
NOAA - National Oceanic and Atmospheric Administration	UTC - Coordinated Universal Time	ESF #11 - Agriculture, Food, Cultural Resources, and Pets
NWS - National Weather Service	UTNG - Utah National Guard	ESF #12 - Energy
PIO - Public Information Officer	VAL - Volunteer Agency Liaison	ESF #13 - Law Enforcement
RMP - Rocky Mountain Power	VOAD - Voluntary Organizations Active in Disaster	ESF #14 - Disaster Recovery
SEOC - State Emergency Operations Center	VDCT - Volunteer and Donations Coordination Team	ESF #15 - Public Information
SERT - State Emergency Response Team	WB - Westbound	ESF #16 - Military Support
SLC - Salt Lake City	WBWCD - Weber Basin Water Conservancy District	
SLCo - Salt Lake County		