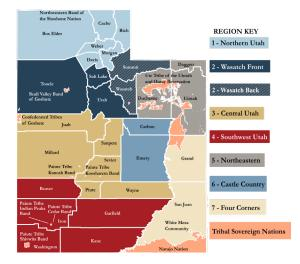
This information is from the previous 24 hours

May 6, 2023 as of 0700



State Lifeline Status















CLICK HERE TO SEE A CURRENT MAP FOR INCIDENTS STATEWIDE

# **Significant State Activity**

### Other Immediate Concerns

- Active The most significant rises are forecasted for the South Fork of Ogden River and Sevier River near Hatch. See Flood Warnings here [NWS Twitter]
- Active Current flood risk is spring runoff, increasing streamflows, and snowmelt. Some reported flood-related landslides are being monitored.

Disclosure is not limited.

# Current State (SERT) Actions

- Active May 1st Utah Water Supply Outlook Report by the Natural Resources Conservation Service (NRCS)
- *Update* Activated Emergency Support Functions: ESF #1, ESF #3, ESF #5, ESF #7, ESF #11, ESF #13, ESF #14, ESF #15, ESF #16, Logistics, VDCT, Volunteer Agency Liaison (VAL), VOAD, Finance, and Air Operations.

# **Current Operational Requests**

• **Update** 10 active requests are in progress regarding various other flooding response and mitigation resources, 1 active request is pending additional information for flooding response. [WebEOC]

# Region 1

#### **Box Elder County**

- New Monitoring Box Elder Creek down through Brigham City. [LNO Correspondence]
- New Bear River went over the river banks on 5/4/23 at 6,500 cfs. PacifiCorp raised release to 8,000 cfs yesterday, with indication levels will go up incrementally through 5/7/23. It takes almost 2 days for flow increases to travel from Cutler Dam to Corinne. All river bottom agricultural lands are currently flooded or will be in the next 24 hours.
  - Communication is occurring with potentially impacted infrastructure: Old Barn Community Theatre, Bear Hollow Ski Resort community, Garland City Culinary Water Facility, Corinne City Sewer Treatment Plant, and one residence. [LNO Correspondence]

#### Weber County

- New Ogden City has declared a local emergency, expiring June 2nd. [LNO Correspondence]
- Update The Bureau of Reclamation is actively monitoring the Causey Reservoir, overflow into the spillway began
  during the morning of 5/4/23 and is ongoing. Residents did a lot of sandbagging. The emergency manager is
  attempting to contact 1 private residence that is now affected by water and was not sandbagged. This may be a
  secondary residence. [Bureau of Reclamation, LNO Correspondence]

#### **Cache County**

- Active The Bureau of Reclamation, Utah Division of Water Resources, and Cache County are actively monitoring
  the Hyrum Dam for potential high-flow releases in the Little Bear River. [Bureau of Reclamation, Interagency Correspondence]
- Active Due to the heavy snowpack, the county has also determined that extending the seasonal restrictions on county roads to motorized vehicles is necessary and appropriate until at least May 15th. [Cache County]

#### **Rich County**

• **Update** UDAF officials estimate that 20-30 ranches along the Bear River have been impacted by flooding. As a result of this emergency, cattle have been evacuated to avoid the rising waters. Some cattle have been lost. UDAF has not yet determined the total number of cattle lost. Read more [UDAF]

# Region 2

#### Salt Lake County

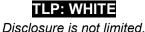
- New SR-210 closed at MP 7 in Little Cottonwood Canyon (LCC) due to a second mudslide. The road has since reopened, with extra safety measures during the day. [UDOT, UDOT Cottownwoody Canyons, LNO Correspondence]
- Active Sugar House Park will be closed to vehicles through at least May 14th as controlled releases from Mountain Dell and Little Dell Reservoirs continue. [SLCo Parks & Recreation Twitter]
- Active SR-190 and SR-210 are being monitored and assessed daily to determine if/when road closures are needed
  for land/mudslides, avalanches, or other hazards. Closures are possible at any time, be prepared & check the road
  status. [UDOT Cottonwood Canyons]

#### **Utah County**

Active Nightly closures of SR-89 at MP 311 are expected. [UDOT]

### Region 3

• No significant updates to report at this time.



### Region 4

#### **Beaver County**

- New Beaver River is running between 165-185 cfs and is starting to max out at times. [LNO Correspondence]
- New Minersville Lake is filling back up very quickly. [LNO Correspondence]

#### **Garfield County**

- New Sevier River flow is dropping slightly as of the morning of 5/5/23. [LNO Correspondence]
- Active Old Town Hatch Structures threatened. The river banks are eroding quickly due to the water taking out the trees that hold the banks. [LNO Correspondence]
- Active Road closure at John's Valley Road thru Black Canyon south of Antimony due to flooding. [LNO Correspondence]

#### **Iron County**

- New Coal Creek is running at 212 cfs, well within tolerance. [LNO Correspondence]
- New Little Salt Lake is filling up after being dry for about 10 years. [LNO Correspondence]
- New Southern Utah University (SUU) Aviation will do drone flights up the county channels to identify problem areas, beginning 5/5/23 or 5/6/23. [LNO Correspondence]

#### Kane County

New Two subdivisions on Cedar Mountain are still experiencing water-covered roads and high flows, but no homes
or people are threatened. [LNO Correspondence]

#### Washington County

- New IRONMAN Planned Event The State Mobile Command Vehicle and the Communications Van arrived on 5/4/23. DEM logistics personnel will be staffing these for the duration of the event. [LNO Correspondence]
- New River flows are dropping. [LNO Correspondence]

# Region 5

#### **Uintah County**

 New Green River in Jensen is anticipated to peak flood stage this weekend. Sand and sandbags are available in Jensen. [LNO Correspondence]

### Region 6/7

### **Carbon County**

New Some concern with Clear Creek flowing into the Scofield Reservoir. The local emergency manager will assess
at the beginning of next week. [LNO Correspondence]

#### **Grand County**

- New Water is flowing over the roadway at Stocks Drive. [LNO Correspondence]
- New Water is flowing over the low water crossing at Sunny Acres. [LNO Correspondence]

#### San Juan County

• New Shares concerns with Sunny Acres, crews are working on mitigation efforts. [LNO Correspondence]

#### Tribal Nations

No significant updates to report at this time.

Impact and activity information is provided by Local Emergency Management partners, the State Emergency Response Team (SERT), and private and non-profit partners through various coordinating communication channels. <u>This is a developing situation, and information may quickly become outdated</u>. Additional situation reports may be made as verified information becomes available.

EMERGENCY DECLARATIONS						
JURISDICTION	EXPIRES	JURISDICTION	EXPIRES	JURISDICTION	EXPIRES	
Draper City	5/24/23	Millard County	8/31/23	Springville City	5/30/23	
Emigration Canyon	5/12/23	Millcreek City	5/13/23	Salt Lake City	5/12/23	
Garfield County	7/3/23	Morgan County	5/18/23	Salt Lake County	5/13/23	
Juab County	5/17/23	North Ogden City	6/2/23	State of Utah	5/18/23	
Kaysville City	5/19/23	Ogden City	6/2/23	Washington County	5/19/23	
Marriott-Slaterville City	6/1/23	Spanish Fork City	5/31/23	Weber County	6/1/23	

### **WEATHER**

#### WEATHER RISK OUTLOOK

Risk levels incorporate potential impacts from weather hazards and likelihood of occurrence for a reasonable worse case scenario.

	Sat 5/6	Sun 5/7	Mon 5/8	Tue 5/9	Wed 5/10	Thu 5/11	Fri 5/12
Northern Utah	River Flooding						
Southern Utah	River Flooding						
Risk I	.evels	Little to None	Minor	Moderate	Major	Extreme	

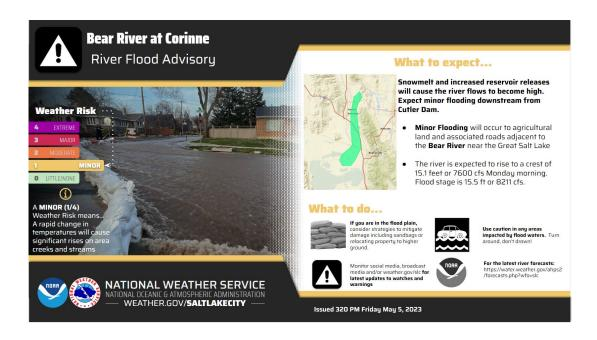
This forecast is accurate as of 5/6/23 at 0631

For a more detailed forecast, click here.

- Active Flood Warnings are in effect in the following areas:
  - Sevier River near Hatch
  - South Fork of the Ogden River near Huntsville
- Active Flood Advisory is in effect for the following area:
  - Bear River at Corinne
- Active Flood Watches are in effect in the following areas:
  - Lower Weber near Plain City
  - o Cache Valley, including the Little Bear River below Hyrum Reservoir
- Active:
  - o Temperatures will remain below seasonal normals through the weekend, reducing impacts from snowmelt.
  - A combination of increased releases and snowmelt may cause the Little Bear River below Hyrum Reservoir to Cutler Reservoir to exceed safe channel capacity. Minor flooding is possible in these areas.

**NEW FLOOD ADVISORY** 

Disclosure is not limited.



Useful Links for Flooding Awareness: Floods.Utah.Gov

View and Download Flood Maps | NWS SLC Twitter | Reservoir Levels | Snow Water Equivalent | SNOTEL | Streamflow Gauges |

Avalanche Risk | Drought Monitor | Water Dashboard | River Levels | NOAA Spring Flood Outlook

Useful Links for Landslide Awareness:

<u>Utah Geologic Hazards Portal</u> | <u>Landslide Current Events</u>

Useful Links for Wildfire Safety Awareness:

<u>UT Public Wildfire Dashboard</u> | <u>Public Safety Power Shutoff Map</u> | <u>Statewide Fire Restrictions</u> | <u>Smoke & Air Quality</u> | <u>Fire & Smoke</u>

<u>Map</u> | <u>Alert Wildfire Cameras</u> | <u>Utah Fire Twitter</u>

#### **Utah Division of Emergency Management**

dem.utah.gov

For questions or comments regarding this report, call 801-538-3400 or email <a href="mailto:esf05planning@utah.gov">esf05planning@utah.gov</a>.

Acronyms				
ESF - Emergency Support Function - ESF Purposes	DCPW - Davis County Public Works			
ESF #1 - Transportation	DEM - (Utah) Division of Emergency Management			
ESF #2 - Communications	EB - Eastbound			
ESF #3 - Public Works and Engineering	ETO - Estimated Time Opening			
ESF #4 - Firefighting	Hwy - Highway			
ESF #5 - Planning	I - Interstate			
ESF #6 - Mass Care	LCC - Little Cottonwood Canyon			
ESF # 7 - Resource Support	LNO - (State to Local) Liaison			
ESF #8 - Health and Medical	MP - Mile Point			
ESF #9 - Search and Rescue	NB - Northbound			
ESF #10 - Hazardous Materials	NOAA - National Oceanic and Atmospheric Administration			

ESF #11 - Agriculture, Food, Cultural Resources, and Pets	NWS - National Weather Service
ESF #12 - Energy	PIO - Public Information Officer
ESF #13 - Law Enforcement	RMP - Rocky Mountain Power
ESF #14 - Disaster Recovery	SEOC - State Emergency Operations Center
ESF #15 - Public Information	SERT - State Emergency Response Team
ESF #16 - Military Support	SLC - Salt Lake City
	SLCo - Salt Lake County
	SNOTEL - SNOpack TELemetry
	SUU - Southern Utah University
	SR - State Route
	TLP - Traffic Light Protocol
	UDAF - Utah Department of Agriculture & Food
	UDOT - Utah Department of Transportation
	UGS - Utah Geological Survey
	UHP - Utah Highway Patrol
	US - United States
	USACE - United States Army Corps of Engineers
	UT - Utah
	UTC - Coordinated Universal Time
	UTNG - Utah National Guard
	VAL - Volunteer Agency Liaison
	VOAD - Voluntary Organizations Active in Disaster
	VDCT - Volunteer and Donations Coordination Team
	WB - Westbound
	WBWCD - Weber Basin Water Conservatory District