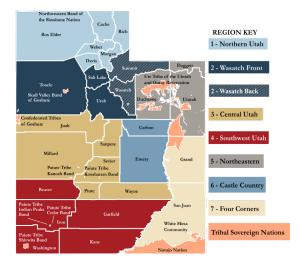
This information is from the previous 24 hours

May 7, 2023 as of 0700



# State Lifeline Status















CLICK HERE TO SEE A CURRENT MAP FOR INCIDENTS STATEWIDE

# **Significant State Activity**

## Other Immediate Concerns

- Active The most significant rises are forecasted for the South Fork of Ogden River and Sevier River near Hatch. See Flood Warnings here [NWS Twitter]
- Active Current flood risk is spring runoff, increasing streamflows, and snowmelt. Some reported flood-related landslides are being monitored.

Disclosure is not limited.

## Current State (SERT) Actions

- Active May 1st Utah Water Supply Outlook Report by the Natural Resources Conservation Service (NRCS)
- *Update* Activated Emergency Support Functions: ESF #1, ESF #3, ESF #5, ESF #7, ESF #11, ESF #13, ESF #14, ESF #15, ESF #16, Logistics, VDCT, Volunteer Agency Liaison (VAL), VOAD, Finance, and Air Operations.

## **Current Operational Requests**

Active 10 active requests are in progress regarding various other flooding response and mitigation resources, 1
 active request is pending additional information for flooding response. [WebEOC]

## Region 1

#### **Box Elder County**

 Active Potentially impacted infrastructure near Bear River: Old Barn Community Theatre, Bear Hollow Ski Resort community, Garland City Culinary Water Facility, Corinne City Sewer Treatment Plant, and one residence. [LNO Correspondence]

#### Cache County

- Active The Bureau of Reclamation, Utah Division of Water Resources, and Cache County are actively monitoring
  the Hyrum Dam for potential high-flow releases in the Little Bear River. [Bureau of Reclamation, Interagency Correspondence]
- Active Due to the heavy snowpack, the county has also determined that extending the seasonal restrictions on county roads to motorized vehicles is necessary and appropriate until at least May 15th. [Cache County]

#### Weber County

• **Update** The Bureau of Reclamation is actively monitoring the Causey Reservoir, overflow into the spillway began during the morning of 5/4/23 and is ongoing. [Bureau of Reclamation, LNO Correspondence]

## Region 2

#### Salt Lake County

- Active Sugar House Park will be closed to vehicles through at least May 14th as controlled releases from Mountain Dell and Little Dell Reservoirs continue. [SLCo Parks & Recreation Twitter]
- Active SR-190 and SR-210 are being monitored and assessed daily to determine if/when road closures are needed
  for land/mudslides, avalanches, or other hazards. Closures are possible at any time, be prepared & check the road
  status. [UDOT Cottonwood Canyons]

#### **Utah County**

• Active Nightly closures of SR-89 at MP 311 are expected. [UDOT]

## Region 3

• No significant updates to report at this time.

Region 4 - New All counties are reporting lower flow levels in creeks and rivers. [LNO Correspondence]

#### **Garfield County**

- Active Old Town Hatch Structures threatened. The river banks are eroding quickly due to the water taking out the trees that hold the banks. [LNO Correspondence]
- Active Road closure at John's Valley Road thru Black Canyon south of Antimony due to flooding. [LNO Correspondence]

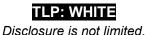
#### Washington County

• *Update* IRONMAN Planned Event - The event was successful, and the DEM Mobile Command Vehicle and Communications Van are returning to Salt Lake City this morning. [LNO Correspondence]

## Region 5

#### **Uintah County**

Active Green River in Jensen is anticipated to reach peak flood stage this weekend. [LNO Correspondence]



# Region 6/7

#### **Carbon County**

Active Some concern with Clear Creek flowing into the Scofield Reservoir. The local emergency manager will
assess at the beginning of next week. [LNO Correspondence]

#### **Grand County**

- Active Water is flowing over the roadway at Stocks Drive. [LNO Correspondence]
- Active Water is flowing over the low water crossing at Sunny Acres. [LNO Correspondence]

#### San Juan County

Active Shares concerns with Sunny Acres, crews are working on mitigation efforts. [LNO Correspondence]

#### Tribal Nations

No significant updates to report at this time.

Impact and activity information is provided by Local Emergency Management partners, the State Emergency Response Team (SERT), and private and non-profit partners through various coordinating communication channels. <u>This is a developing situation, and</u> information may quickly become outdated. Additional situation reports may be made as verified information becomes available.

| EMERGENCY DECLARATIONS    |         |                   |         |                   |         |
|---------------------------|---------|-------------------|---------|-------------------|---------|
| JURISDICTION              | EXPIRES | JURISDICTION      | EXPIRES | JURISDICTION      | EXPIRES |
| Draper City               | 5/24/23 | Millard County    | 8/31/23 | Springville City  | 5/30/23 |
| Emigration Canyon         | 5/12/23 | Millcreek City    | 5/13/23 | Salt Lake City    | 5/12/23 |
| Garfield County           | 7/3/23  | Morgan County     | 5/18/23 | Salt Lake County  | 5/13/23 |
| Juab County               | 5/17/23 | North Ogden City  | 6/2/23  | State of Utah     | 5/18/23 |
| Kaysville City            | 5/19/23 | Ogden City        | 6/2/23  | Washington County | 5/19/23 |
| Marriott-Slaterville City | 6/1/23  | Spanish Fork City | 5/31/23 | Weber County      | 6/1/23  |

## **WEATHER**

## WEATHER RISK OUTLOOK

Risk levels incorporate potential impacts from weather hazards and likelihood of occurrence for a reasonable worse case scenario.

|               | Sun 5/1     | 7 Mon 5/8          | Tue 5/9        | Wed 5/10       | Thu 5/11       | Fri 5/12       | Sat 5/13       |
|---------------|-------------|--------------------|----------------|----------------|----------------|----------------|----------------|
| Northern Utah | River Flood | ing River Flooding | River Flooding |
| Southern Utah | River Flood | ing River Flooding | River Flooding |
| Risk          | Levels      | Little to None     | Minor          | Moderate       | Major          | Extreme        |                |

This forecast is accurate as of 5/7/23 at 0657

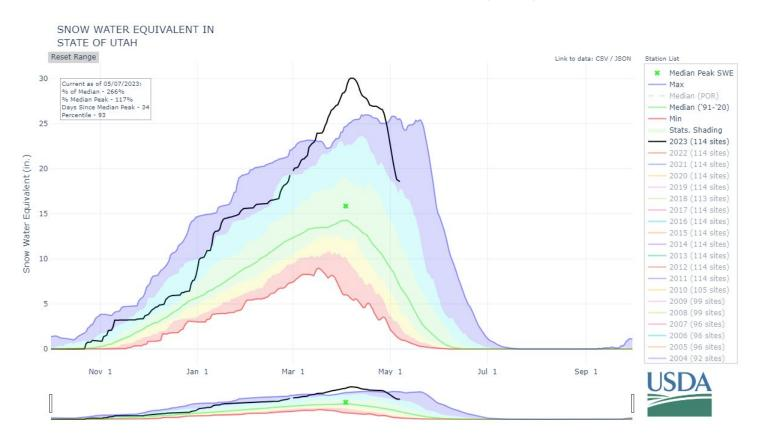
For a more detailed forecast, click here.

- Active Flood Warnings are in effect in the following areas:
  - Sevier River near Hatch
  - South Fork of the Ogden River near Huntsville
- Active Flood Advisory is in effect for the following area:
  - o Bear River at Corinne
- Active Flood Watches are in effect in the following areas:
  - Lower Weber near Plain City
  - Cache Valley, including the Little Bear River below Hyrum Reservoir
- Active:
  - o Temperatures will remain below seasonal normals through the weekend, reducing impacts from snowmelt.



 A combination of increased releases and snowmelt may cause the Little Bear River below Hyrum Reservoir to Cutler Reservoir to exceed safe channel capacity. Minor flooding is possible in these areas.

# SNOW WATER EQUIVALENT (SWE)



Useful Links for Flooding Awareness:

## Floods.Utah.Gov

<u>View and Download Flood Maps | NWS SLC Twitter | Reservoir Levels | Snow Water Equivalent | SNOTEL | Streamflow Gauges | Avalanche Risk | Drought Monitor | Water Dashboard | River Levels | NOAA Spring Flood Outlook</u>

Useful Links for Landslide Awareness:

Utah Geologic Hazards Portal | Landslide Current Events

Useful Links for Wildfire Safety Awareness:

<u>UT Public Wildfire Dashboard | Public Safety Power Shutoff Map | Statewide Fire Restrictions | Smoke & Air Quality | Fire & Smoke Map | Alert Wildfire Cameras | Utah Fire Twitter</u>

## **Utah Division of Emergency Management**

dem.utah.gov

For questions or comments regarding this report, call 801-538-3400 or email esf05planning@utah.gov.

| Acronyms  |   |  |
|---|---|--|
| ESF - Emergency Support Function - ESF Purposes | DCPW - Davis County Public Works              |  |
| ESF #1 - Transportation                         | DEM - (Utah) Division of Emergency Management |  |

| ESF #2 - Communications                                   | EB - Eastbound  |
|---|---|
| ESF #3 - Public Works and Engineering                     | ETO - Estimated Time Opening  |
| ESF #4 - Firefighting                                     | Hwy - Highway   |
| ESF #5 - Planning   | I - Interstate  |
| ESF #6 - Mass Care  | LCC - Little Cottonwood Canyon  |
| ESF # 7 - Resource Support                                | LNO - (State to Local) Liaison  |
| ESF #8 - Health and Medical                               | MP - Mile Point   |
| ESF #9 - Search and Rescue                                | NB - Northbound   |
| ESF #10 - Hazardous Materials                             | NOAA - National Oceanic and Atmospheric Administration  |
| ESF #11 - Agriculture, Food, Cultural Resources, and Pets | NWS - National Weather Service  |
| ESF #12 - Energy  | PIO - Public Information Officer  |
| ESF #13 - Law Enforcement                                 | RMP - Rocky Mountain Power  |
| ESF #14 - Disaster Recovery                               | SEOC - State Emergency Operations Center  |
| ESF #15 - Public Information                              | SERT - State Emergency Response Team  |
| ESF #16 - Military Support                                | SLC - Salt Lake City  |
|   | SLCo - Salt Lake County   |
|   | SNOTEL - SNOpack TELemetry  |
|   | SUU - Southern Utah University  |
|   | SR - State Route  |
|   | TLP - Traffic Light Protocol  |
|   | UDAF - Utah Department of Agriculture & Food  |
|   | UDOT - Utah Department of Transportation  |
|   | UGS - Utah Geological Survey  |
|   | UHP - Utah Highway Patrol   |
|   | US - United States  |
|   | USACE - United States Army Corps of Engineers   |
|   | UT - Utah   |
|   | UTC - Coordinated Universal Time  |
|   | UTNG - Utah National Guard  |
|   | VAL - Volunteer Agency Liaison  |
|   |   |
|   | VOAD - Voluntary Organizations Active in Disaster   |
|   | VOAD - Voluntary Organizations Active in Disaster  VDCT - Volunteer and Donations Coordination Team |



Disclosure is not limited.

| WBWCD - Weber Basin Water Conservatory District |
|---|